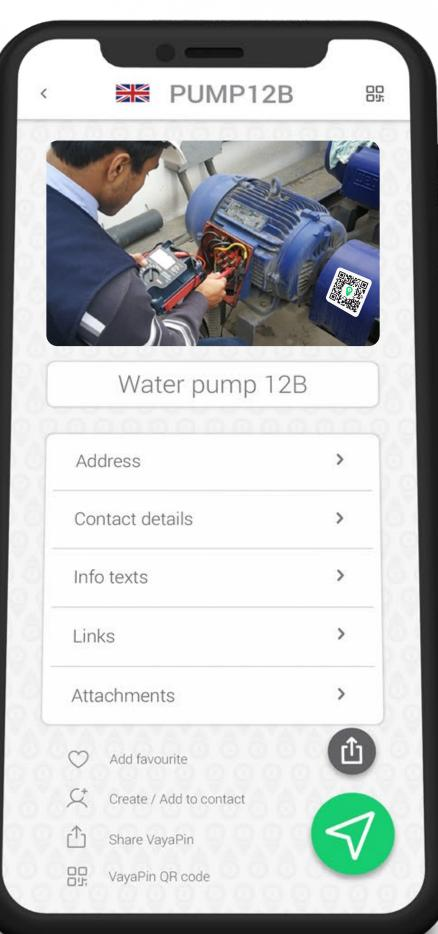
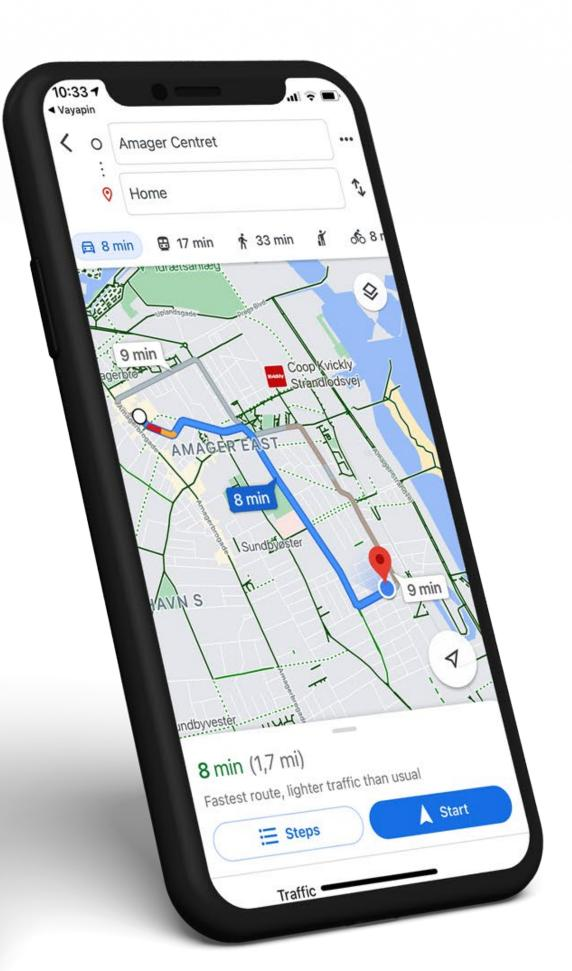


VAYAPIN IS THE ADDRESS OF THE FUTURE











VayaPin is a tool that simplifies addresses by converting challenging GEO coordinates (GPS) into a **SHORT, SIMPLE & PRECISE CODE.**This system can be used for creating digital addresses or mapping an object and adding relevant and useful information to this location.



VAYAPIN TRANSFORMS THIS



Lat: 38.97248654389

Long: 1.37662398723

(GPS coordinates)

INTO THIS



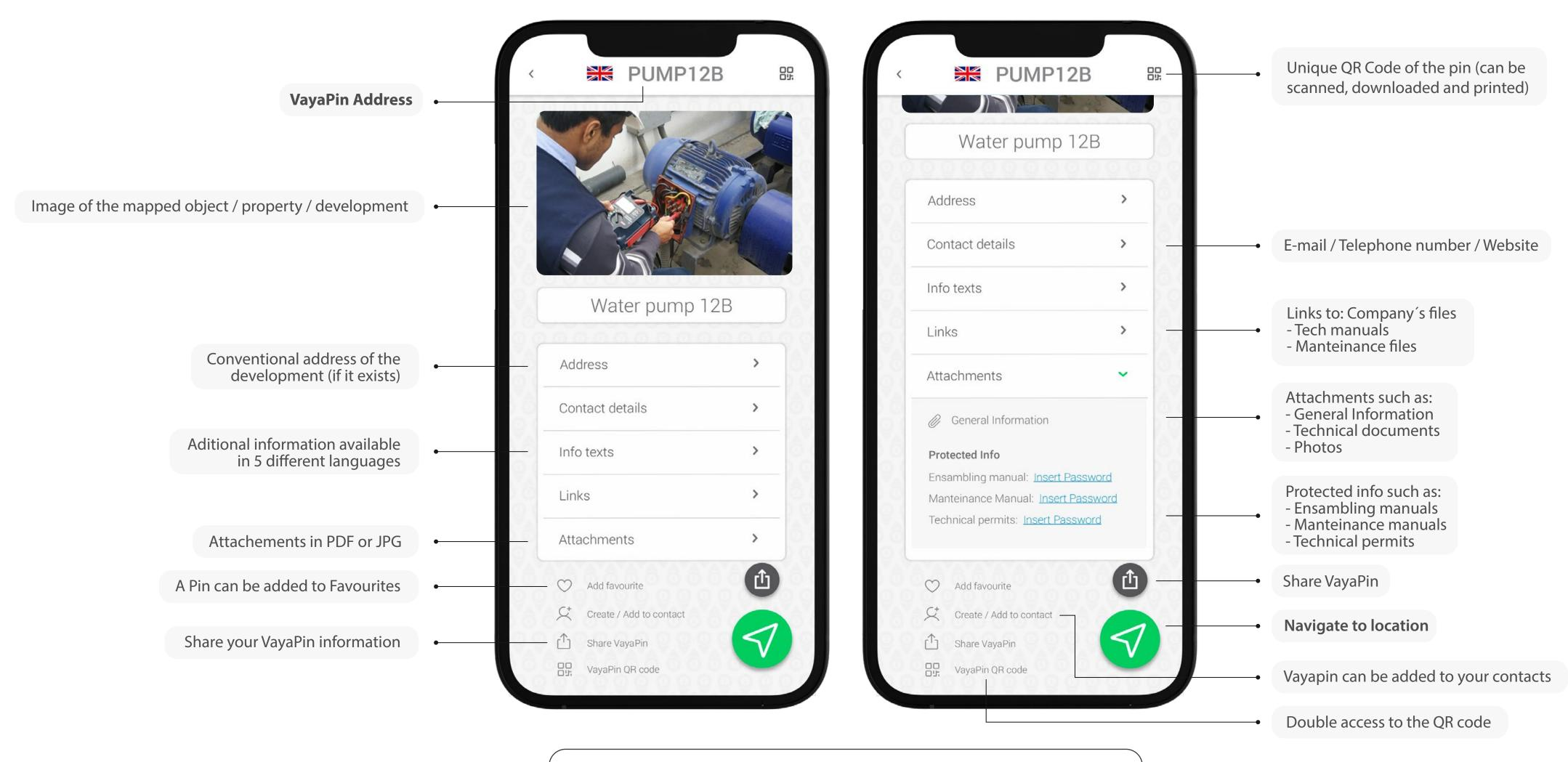


A SIMPLE AND PRECISE CODE



THE MOST FEATURE-PACKED ADDRESS SYSTEM EVER SEEN

VayaPin not only creates a unique customized address, but also adds amazing features / information to it.

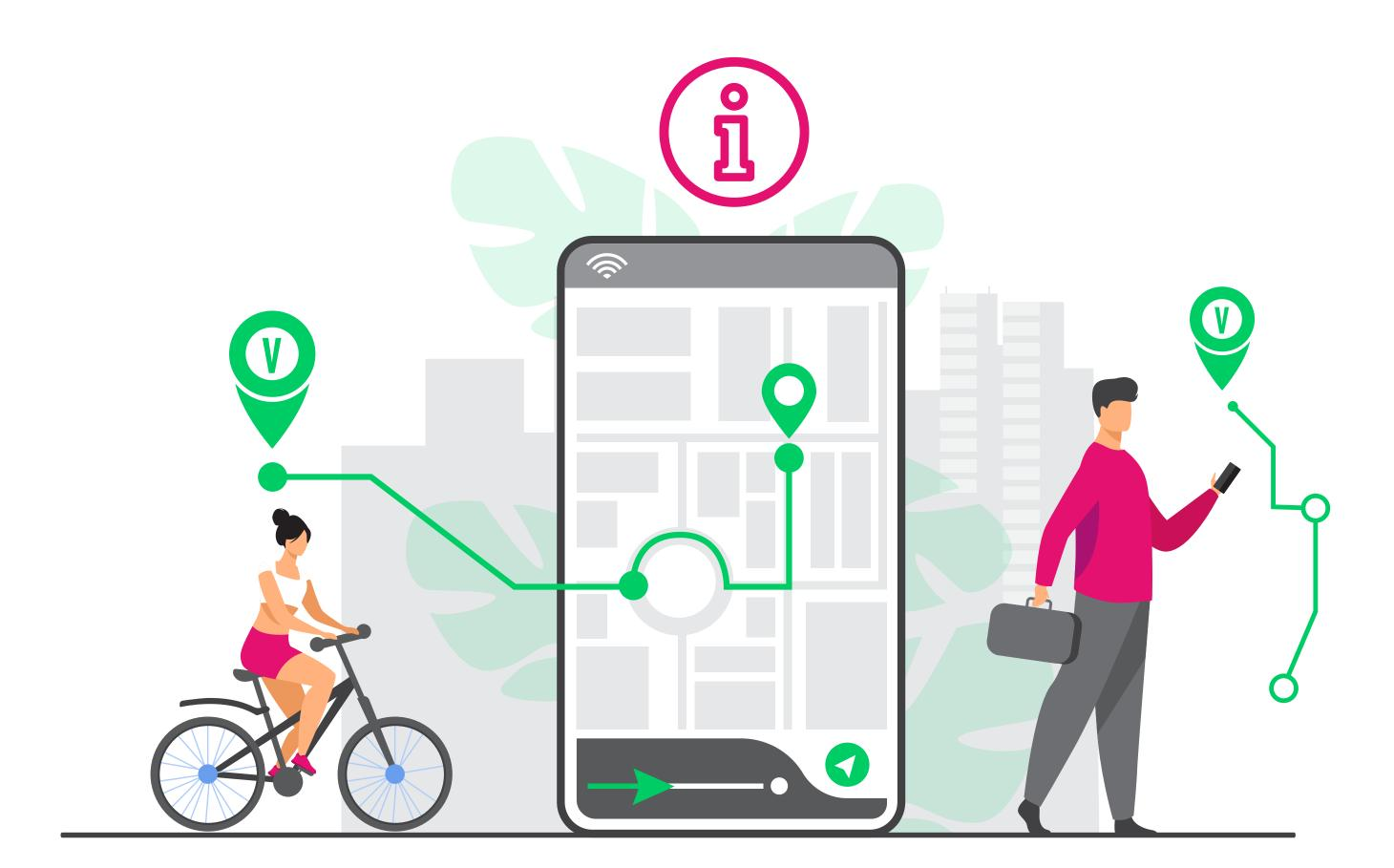


The owner of the pin chooses which information will be displayed publicly and which will be password protected.



NAVIGATION

When someone enters the name of the pin or scans the **QR code**, they can access to all the information available in that pin.






NAVIGATION

There are several map providers that will take you from A to B However, all these systems are useless if we don't know B.

VAYAPIN DEFINES B EASY & ACCURATELY.

With our solution, the user can choose **ANY** existing map provider to guide him/ her to the location of the pin.














PRECISION

A **VayaPin** is as precise as the Map providers used to set and navigate to the actual pin.

When entering the same GPS coordinate into different Map solutions, such as Google Maps or Waze, the precision of the pin may vary depending on their accuracy.


With our feature "Add picture of location/object", the user will know exactly what to look for.





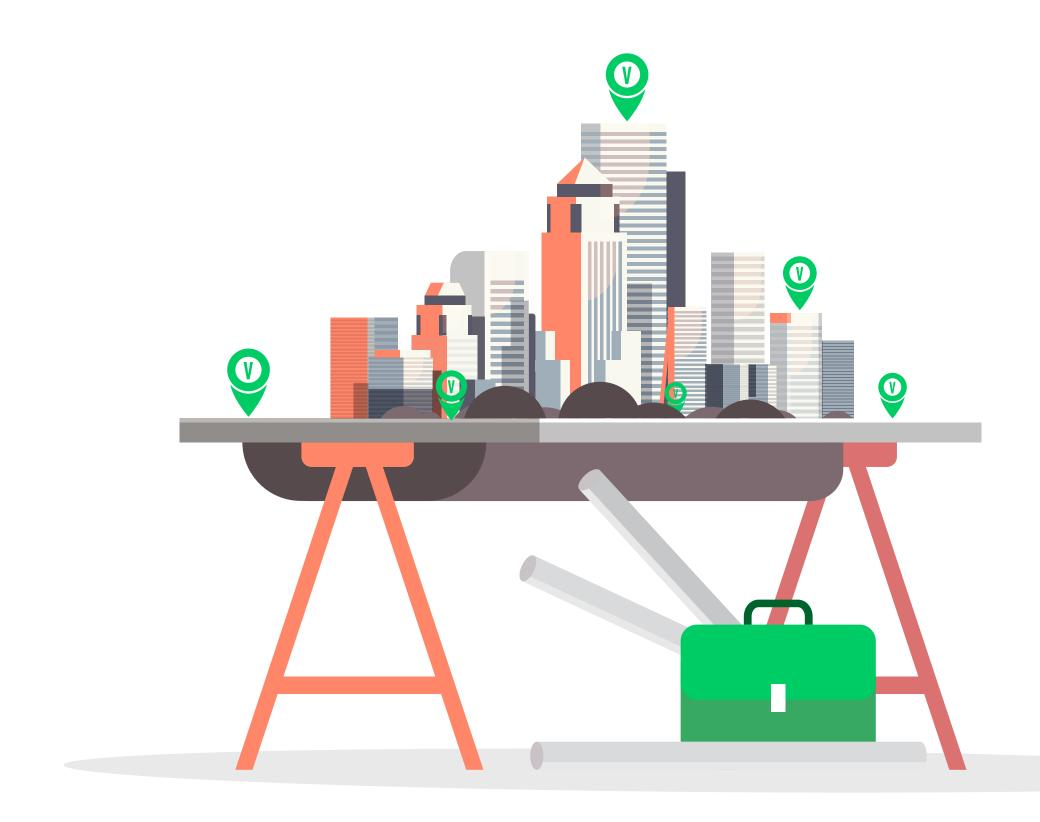
PLANNING AND DEVELOPMENT

VayaPin becomes a valuable support tool from the beginning of a project planning, as it simplifies the demarcation and use of precise locations.





It also enhances efficiency when communicating information about a pin to the different involved parties, such as installation technicians, maintenance department, developers, suppliers, etc.






ONE SINGLE SOURCE OF INFORMATION

Along with a precise and easy-to-share location, our solution can be used as the single source / access to information, minimizing the issues of passing down information among too many parties.

• A **VayaPin** can group and link all information related to a specific location / point. I.e.DropBox links, technical manuals, maintenance information, photos, permits, contracts.



• Each VayaPin has a unique QR code that can be printed and displayed at any location.






PROTECTION OF INFORMATION

• Each information section inside a **VayaPin** (Location, Contact Details, files, links, etc.) can be password protected individually or grouped under the same password, ensuring that only granted personal can access it.






• Each password can be set with a time limit and once the time runs out, that password expires. Then, only the pin owner have access and can create a new password.





QR CODE

Each VayaPin has a QR code that can be printed and scanned even as small as 1,5cm of diameter.





A VAYAPIN CAN MAP / GIVE AN ADDRESS TO ANYONE & ANYTHING, ANYWHERE







WATER PUMP









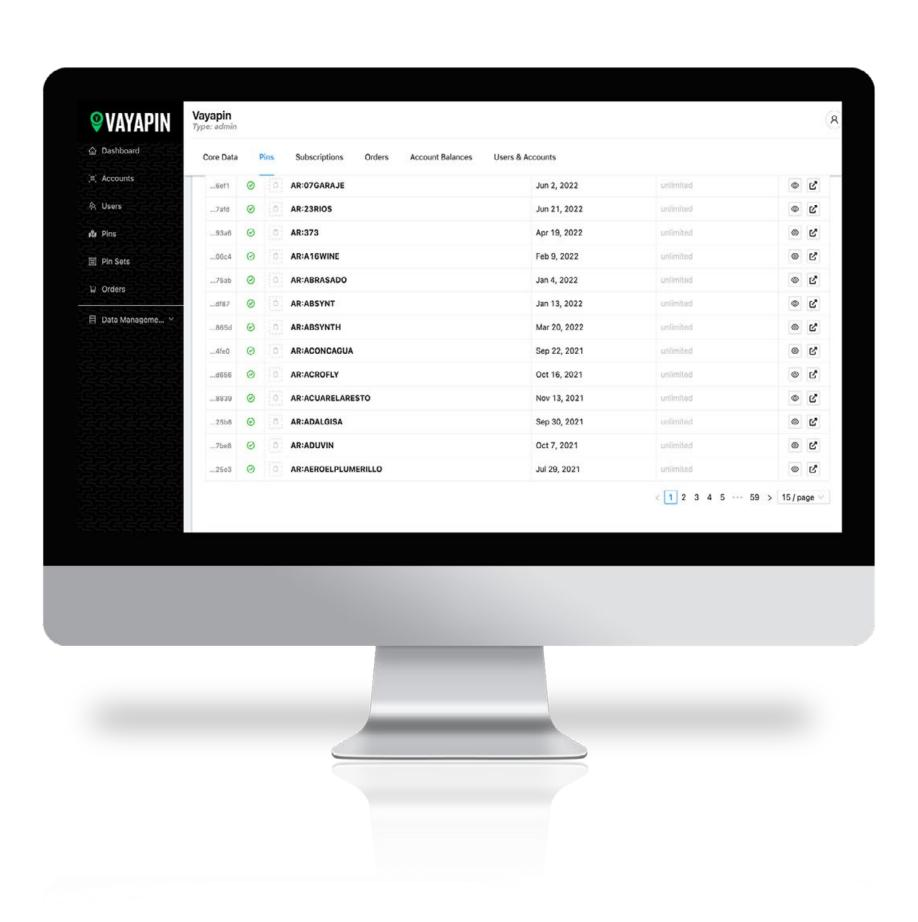
TELEPHONE POLE



PIN MANAGEMENT

Our back-end system for business accounts allows:

- Manage pin groups
- Upload and control the information available on each pin
- Update necessary information
- Manage passwords





SUMMARY

- VayaPin is a simple, efficient and reliable solution
- Welps to improve communication among technical parties
- Improves efficiency during planning, development and maintenance processes.





For more information please don't hesitate to contact us:





Claus Mikkelsen CEO

Co-Founder



www.vayapin.com

